## University of Nebraska - Lincoln

# DigitalCommons@University of Nebraska - Lincoln

USDA National Wildlife Research Center - Staff **Publications** 

U.S. Department of Agriculture: Animal and Plant Health Inspection Service

February 2004

# Effects of Aerial Lines on Red-winged Blackbird Nesting

William H. Clark North Dakota State University, Fargo

George M. Linz USDA/APHIS/WS National Wildlife Research Center, george\_m\_linz@yahoo.com

William J. Bleier North Dakota State University, Fargo

Follow this and additional works at: https://digitalcommons.unl.edu/icwdm\_usdanwrc



Part of the Environmental Sciences Commons

Clark, William H.; Linz, George M.; and Bleier, William J., "Effects of Aerial Lines on Red-winged Blackbird Nesting" (2004). USDA National Wildlife Research Center - Staff Publications. 362. https://digitalcommons.unl.edu/icwdm\_usdanwrc/362

This Article is brought to you for free and open access by the U.S. Department of Agriculture: Animal and Plant Health Inspection Service at DigitalCommons@University of Nebraska - Lincoln. It has been accepted for inclusion in USDA National Wildlife Research Center - Staff Publications by an authorized administrator of DigitalCommons@University of Nebraska - Lincoln.

## Published in National Sunflower Association Research Forum Papers 2004.

The annual NSA Research Forum is highly regarded as the premier conference at which private and public researchers present the results of their latest sunflower research. For nearly a quarter of a century, the National Sunflower Association has produced the workshop as a forum for sunflower research to be shared with the public.

Papers from NSA Research Forums 2003 and later are online at: http://www.sunflowernsa.com/research/default.asp?contentID=70

**NSA Contact Information** 

National Sunflower Association 4023 State Street Bismarck, ND 58503-0690 (701) 328-5100 (888) 718-7033

# **Effects of Aerial Lines on Red-winged Blackbird Nesting**

## William H. Clark<sup>1</sup>, George M. Linz<sup>2</sup>, William J. Bleier<sup>1</sup>

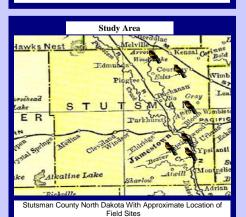
1. Biological Sciences, NDSU, Fargo, ND 58105 2. USDA NWRC Great Plains Field Station, Bismarck, ND 58501

#### Introduction

The Red-winged blackbird (RWBL) is one of the most abundant birds in all of North America (Dolbeer 1980, Beletsky 1996), Redwinged blackbird damage to crops continues to be a dilemma in localized areas of the United States (Dolbeer 1980). In addition to economic losses, bird damage may intensify conflicts between agricultural interests and the enforcement of laws defending wildlife and their habitats (Stone et al. 1984). When chemicals are shown to be environmentally harmful or when public unease grows over the mass killing of wildlife, new methods of repelling blackbirds need to be evaluated. A more humane and less hazardous technique is the use of aerial lines to repel birds. Although the use of lines is not a new technique (McAtee and Piper 1936), applications have been preformed largely on aquatic sites. Overall aerial lines have shown promise in reducing bird damage in both agriculture and aquaculture facilities. The purpose of the study is to determine if the presence of aerial lines in nesting territories affects reproductive effort of red-winged blackbirds, and determine the spacing, type, and size of aerial lines that serve as an effective deterrent for highly motivated (territorial) red-winged blackbirds.



Blackbird Damage to a Sunflower Head





#### Methods

During the spring of 2003, six roadside ditches were chosen in the vicinity of Pingree North Dakota Roadside ditches were selected based on the following parameters; percent of cattail (>75%), width of ditch (>3m), length of ditch (>30m) and presence of territorial RWBL (>6). FireLine® (fishing line) (4.5 kg) and monofilament line (fishing line) (4.5 kg) were strung horizontally between two vertical wooden poles, which were placed within the bird's territory. The poles were 6 meters apart and the height of the lowest line was just above the height of the vegetation. Lines were tied to one pole and then secured to the other pole with a metal clip. Consequently, if a bird collided with one of the lines, the line would come loose from the clip and the bird would not be injured. Six different "treatments" were tested. One territory served as a sham, that is, there was no treatment at all, other than two strands of flagging tied to two cattail stalks that are 6 meters apart. In a second treatment (control), two wooden poles spaced 6 meters apart were placed within a territory. Four additional treatments included poles spaced at 6 meters with monofilament line or FireLine® strung between the poles. One of these treatments had 30-cm spacing between each line and another one had 60-cm spacing between lines (see Figure 1 for a plot diagram)

The reproductive effort of individuals was evaluated with nest checks that occurred at three-day intervals. During these checks, data on number of eggs, hatch date, number of nestlings, and number of individuals fledged were collected. After the data were collected Program MARK was used to predict a daily survival rate for each of the focal nests and a model that best fits the data.





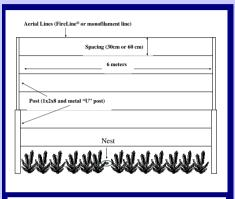
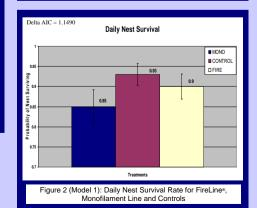


Figure 1: Diagram of a Treatment Plot

#### Results

A total of 36 focal nests were observed in this study: 6 nests in each of the 6 treatments. Program MARK designed two models that best explained the data. The delta AlC values show that the two models are not significantly different (delta AlC<2) – Model 1 which compares daily survival rate of FireLine® (30 cm and 60 cm), monofilament line (30 cm and 60 cm) and Controls (Sham and Control)(Figure 2), and Model 2 which compares aerial lines (FireLine® and monofilament line(30 cm and 60 cm) and Control (Sham and Control) (Figure 3). Daily nest survival is lower in both models for those plots with aerial lines present. Due to the small sample size, no inferences can be made on the differences between FireLine® and monofilament line.



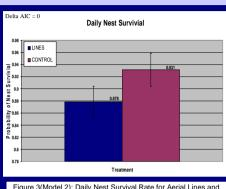


Figure 3(Model 2): Daily Nest Survival Rate for Aerial Lines and Controls

#### Management Implications

Together, North Dakota, South Dakota and Minnesota loose approximately 20 million dollars a year to crop predation by RWBL. This research will be used to evaluate a new technique to reduce sunflower depredation by RWBL. The use of this technique is not leasible for large fields but may be a good technique for small high-value fields. Fields in which the the sunflower heads are normally bagged may now have a alternative technique that requires less effort. In conclusion this technique does seem to have an effect on RWBL fecundity by decreasing the daily survival rate of their nests. Further research will be done to evaluate the use of this technique to protect sunflower.

### Acknowledgements

We thank Drs. Mark Clark, Gary Nuechterlein, and Paul Ode for their insight and suggestions with our study. Bryan Safratowich provided pictures for this poster. This research was funded jointly by the National Wildlife Research Center, a unit within the Wildlife Services program of the United States Department of Agriculture, Animal and Plant Health Inspection Service, and the Department of Biological Sciences at North Dakota State University.

#### Literature Cited

Beletsky, L. D. 1996. The Red-winged Blackbird. London:

Dolbeer, R. A. 1980. Blackbirds and corn in Ohio. U.S. Fish and Wildl. Serv. Resour. Publ. 136. 18pp.

McAtee, W. L., and S. E. Piper. 1936. Excluding birds from reservoirs and fish ponds. U.S. Dep. Agric. Leafl. 120.

Stone, W. B., S. R. Overmann, and J. C. Okoniewski. 1984. Intentional poisoning of birds with parathion. Condor 86:333-336.